Review of Petition to Annex 0.562 +/- acres from Prairie Township to the city of Columbus by Richard and Cindy Williamson. Case #ANX-EXP2-01-12 (ECONOMIC DEVELOPMENT & PLANNING)

WHEREAS, the Commissioners of Franklin County, State of Ohio, proceeded to journalize the petition that Richard and Cindy Williamson filed on January 9, 2012 and solicited to and/or been heard by all persons desiring to be reviewed for or against the granting of the Expedited Type 2 petition, and having considered all the facts with reference thereto, being fully advised, and

WHEREAS, the Commissioners make the following findings based upon the exhibits and testimony presented at the review of this matter:

- 1. The petition does meet all the requirements set forth in, and was filed in the manner provided in, section 709.021 of the Revised Code.
- 2. The persons who signed the petition are owners of the real estate located in the territory proposed for annexation and constitute all of the owners of real estate in that territory.
- 3. The territory proposed for annexation does not exceed five hundred acres.
- 4. The territory proposed for annexation shares a contiguous boundary with the municipal corporation to which annexation is proposed for a continuous length of at least five percent of the perimeter of the territory proposed for annexation.
- 5. The annexation will not create an unincorporated area of the township that is completely surrounded by the territory proposed for annexation.
- 6. The municipal corporation to which annexation is proposed has agreed to provide to the territory proposed for annexation the services specified in the relevant service ordinance #0072-2012, passed on January 23, 2012 by the city of Columbus.

Review of Petition to Annex 0.562 +/- acres from Prairie Township to the city of Columbus by Richard and Cindy Williamson. Case #ANX-EXP2-01-12 (ECONOMIC DEVELOPMENT & PLANNING)

BE IT RESOLVED BY THE BOARD OF COUNTY COMMISSIONERS OF FRANKLIN COUNTY, OHIO:

That, in accordance with the findings made in the preamble, which are incorporated herein, the prayer of the Petition be *approved*, and the territory sought to be annexed by the petition filed herein *shall* be annexed to the city of Columbus, Ohio, in accordance with the law; that the orders and proceedings of this board relating to the Petition, and map and description attached thereto, and all papers on file relating to this matter be delivered forthwith to the Clerk of Council, city of Columbus, Ohio.

Prepared by: R. Lee Brown

C: Economic Development & Planning Department

SIGNATURE SHEET

Resolution No. 0135-12

February 14, 2012

REVIEW OF PETITION TO ANNEX 0.562 +/- ACRES FROM PRAIRIE TOWNSHIP TO THE CITY OF COLUMBUS BY RICHARD AND CINDY WILLIAMSON. CASE #ANX-EXP2-01-12

(Economic Development and Planning)

Upon the motion of Commissioner John O'Grady, seconded by Commissioner Paula Brooks:

Voting:

Paula Brooks, President John O'Grady

Aye Aye

Board of County Commissioners Franklin County, Ohio

CERTIFICATE OF CLERK

IT IS HEREBY CERTIFIED that the foregoing is a true and correct transcript of a resolution acted upon by the Board of County Commissioners, Franklin County, Ohio on the date noted above.

Debra A Willaman, Clerk

Board of County Commissioners

Franklin County, Ohio



CommissionersMarilyn Brown, President
Paula Brooks
John O'Grady

Economic Development & Planning Departmentlames Schimmer, Director

Application for

Annexation Petition

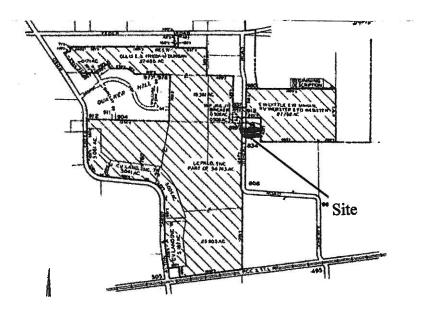
Expedited Type 2 Pursuant to ORC §709.023



James Schilliner, Director				
Property Information				Staff Use Only
Site Address 842 DOHERTY ROAL)			Case #
Parcel ID(s)	Total Acreage			HUX-EXPZ
240-000/60 From Township	To Municipality	562 ACR	E	ANY-E4P2 01-12
Peareie		MBIRZ		
Property Owner Information				Hearing date:
Richard Civily 6	Julhan	NSON		Date filed:
Address 842 DOHERTY	ROAC			Foresid
				Fee paid SO. W
				Receipt # 456376
Phone # 614 - 314 - 6446	Fax#			Notifications deadline:
				5 days ///3//2
Email C.D.M SERVICE (2) F	YCITE .	COM		Svc statement/deadline: 20 days
				1/28/1/2
Attorney/Agent Information				Document Sübmission
Name				The following documents must
Address				accompany this application on letter-sized 8 ½" x 11" paper:
N/A				
				Legal description of property
Phone #	Fax#			Map/plat of property
		**************************************		List of adjacent properties
Email				List of adjacent properties
				L.
Walver of Right to Appeal				
WHOEVER SIGNS THIS PETITION EXPRESS	Y WAIVES THE	IR RIGHT TO APP	EALIN LAW OR	FOLITY FROM THE
BOARD OF COUNTY COMMISSIONERS' ENT	RY OF ANY RES	SOLUTION PERTA	UNING TO THIS S	PECIAL ANNEXATION
PROCEDURE, ALTHOUGH A WRIT OF MAND ITS DUTIES REQUIRED BY LAW FOR THIS S) TO PERFORM
7/1/11/11	75-15	1.1	11111:	1-5-10
Property Owner Di	ate	Property Owner	William	Date Date
		0		
Property Owner Da	ate	Property Owner		Date
		····		DECEIVED

150 South Front Street, FSL Suite 10, Columbus, Ohio 43215- 7104 Tel: 614-525-3094 Fax: 614-525-7155 www.FranklinCountyOhio.gov

JAN - 9 2012/97

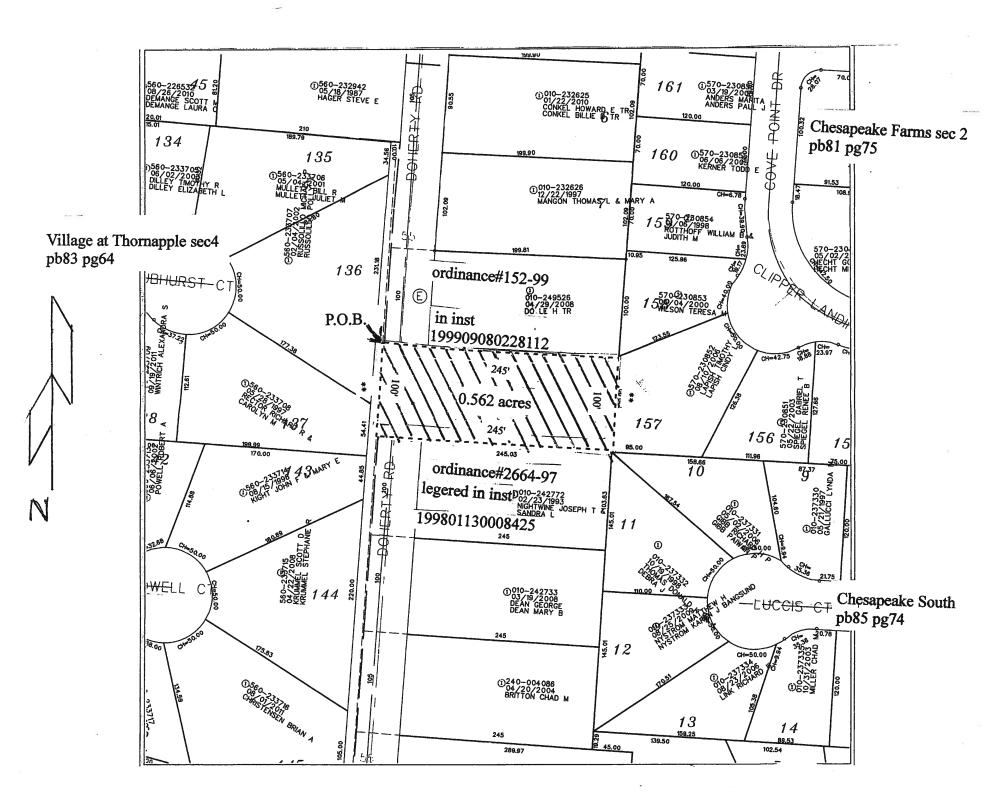


Proposed 0.562 acre annexation From Prairie twp to the city of Columbus

situate in v.m.s. No7326, Prairie, twp, Franklin county Ohio.

ANNEXATION
PLAT & DECRIPTION
ACCEPTABLE
DEAN C. RINGLE, P.E., P.S.
FRANKLIN COUNTY ENGINEER

By Date 10 3 11



LEGEND

EXISTING CITY OF COLUMBUS CORP. LINE

Ordinance #830-79 and recorded in Misc.Rec.174, Page 439

AREA TO
BE ANNEXED

1	25'	50'	100'
t_			
	1"=	100'	

RECEIVED

OCT 3 1 2011

Franklin County Engineer Dean C. Ringle, P.E., P.S.

ANNEXATION
PLAT & DECRIPTION
ACCEPTABLE
DEAN C. RINGLE, P.E., P.S.
FRANKLIN COUNTY ENGINEER

By 38 Date 10/81/11

Situated in the state of Ohio, County of Franklin, Township of Prairie, in Virginia Military Survey No. 7326, being all of a 0.562 acre tract conveyed to Richard & CindyWilliamson instrument # 201108150101433 all records being of the Recorder's Office, Franklin County, Ohio, and being more particularly described as followed:

Beginning at the northwest corner of said Williamson 0.562 acre tract and the Le H. Do, 0.562 acre tract, also being in the city of Columbus Corporation Line as established by Ordinance No. 830-79 and as shown of record in Miscellancous Record 174, Page 439, and ordinance # 152-99 as shown recorded in instrument # 199909080228112 and also being on the east line of the Villiage at Thornapple Section 4, as is numbered and delineated upon the record plat thereof, of record in Plat Book 83, Page 64 and also being in the Original West right-of-way line of Doherty Roard (30 feet Wide);

Thence easterly, along the north line of said Williamson 0.562 acre tract and the south line of said Le H Do 0.562 acre tract, along said corporation line cord 152-99 approximately 245 feet to a point at the northeast corner of the City of Columbus Corporation Line as established by Ordinance No. 830-79 and as said point also being the northeast corner of Williamson 0.562 acre tract, and the southeast corner of said Do acre tract, said point also being the northwest corner of Lot 157 of Chesapeake Farms Section 2 as is numbered and delincated upon the recorded plat thereof, of record in plat book 81, Page 75.

Thence southerly, along the east line of said Williamson 0.562 acre tract and along part of the west line of said Lot 157 of said Chesapeake Farms Section 2, and along said City of Columbus Corporation Line established by ordinance No. 830-79 approximately 100 feet to the southeast corner of said Williamson 0.562 acre tract, and the northeast corner of the Joseph T. & Sandra L. Nightwine 0.573 acre tract;

Thence westerly, along the north line of said Nightwine 0.573 acre tract and the south line of said Williamson 0.562 acre tract, and along an existing City of Columbus Corporation Line as established by Ordinance 2664-99 and as shown in Instrument # 199801130008425 approximately 245 feet to a point in said City of Columbus Corporation Line as established by said Ordinance No. 830-79, also being a point in the east line of said The Village at Thornapple Section 4 in the Original west right-of-way of Dorherty Road and also being the northwest corner of said Nightwine 0.573 acre tract, and the southwest corner of said Williamson 0.562 acre tract;

Thence northerly, along the west line of said Williamson 0.562 acre tract and the original west right-of-way line of Doherty Road and along said City of Columbus Corporation Line as established by Ordinance No. 830-79 and also being part of the east line of said The Villiage at Thronapple Section 4 approximately 100 feet to the place of beinning <u>CONTAINING 0.573 ACRES</u> of land, more or less.

This Description was prepared from documents of record, recorded in the Franklin County Recorder's Office, and in the Franklin County Engineers Office for the purpose of Annexation only and is not intended for use as an actual field survey, By Richard Williamson on 10/17/2011

RECEIVED

RECEIVED

OCT 3 1 2011

JAN - 9 2012 / P

Franklin County Engineer Dean C. Ringle, P.E., P.S. Franklin County Planning Department Franklin County, OH



City of Columbus Legislation Report

Office of City Clerk 90 West Broad Street Columbus OH 43215-9015 columbuscitycouncil.org

12JAN 27 AMS:23

ORIGINA

File Number: 0072-2012

Emergency

File ID: 0072-2012

Township

Type: Ordinance

Status: Consent Passed

MXG-Rauson

1/27/12

Version: 1

*Committee: Development Committee

File Created: 01/10/2012

File Name: Annexation Service AN11-011: .562 Acres, Prairie

Auditor Cert #:

Cost:

Final Action:

Auditor: When assigned an Auditor Certificate Number I, the City

Auditor, hereby certify that there is in the treasury, or anticipate to come into the treasury, and not appropriated for any other purpose, the amount of money specified

hereon, to pay the within Ordinance.

Contact Name/No.:

Lori Baudro 645-6986

Floor Action (Clerk's Office Only) JAN 23 2012 Passed 7-0

Mayor's Action	JAN 25 2012	Council Action	n / / / /
VIII.		JAN 23 2012	hehn A. Wither
Mayor	Date	Date Passed/ Adopted	President of Council
Veto	Date		City Clerk

Title: To set forth a statement of municipal services and zoning conditions to be provided to the area contained in a proposed annexation (AN11-011) of .562 + acres in Prairie Township to the City of Columbus as required by the Ohio Revised Code; and to declare an emergency.

Sponsors:

Indexes:

Attachments: ORD0072-2012 AN11-011 Legal Description,

ORD0072-2012 AN11-011 Map (Doherty

Road.562 acres)

Approval History

Version	Date	Approver	Action
1	01/10/2012	Nichole Brandon	Approved
1	01/10/2012	ATTORNEY APPROVER	Approved
Notes	jsg		Sc.

History of Legislative File

Ver.	Acting Body:	Date:	Action:	Sent To:	Due Date:	Return	Result:
	*					Date:	

EBOCO: Following review and approval, when required, the Equal Business Opportunity Commission Office certifies compliance with Title 39 as of date listed.

City Attorney: Following review and approval, when required, this ordinance has been reviewed by the City Attorney's Office as to its form and legality only.

Explanation

AN11-011

BACKGROUND: This ordinance is being submitted to set forth the municipal services and zoning conditions the city of Columbus will provide upon annexation of a territory located in Prairie Township. This ordinance is required by the Ohio Revised Code (ORC) as enacted by the General Assembly of the State of Ohio. An annexation petition has been filed with Franklin County for this property. A service ordinance must be passed before the annexation meeting takes place before the Board of County Commissioners of Franklin County. Information regarding municipal services that would be available, should the subject site be annexed, has been compiled and is reflected in this ordinance. If the petition is approved by the County Commissioners, a second City ordinance accepting the annexation will be necessary to complete the process. The time frames specified in the ORC require that this legislation be filed as emergency.

FISCAL IMPACT: The statement of municipal services and zoning conditions for a proposed annexation area has no fiscal impact. While provision of the stated services does represent cost to the city, annexation of land also has the potential to create revenue to the city.

Title

To set forth a statement of municipal services and zoning conditions to be provided to the area contained in a proposed annexation (AN11-011) of $.562 \pm$ acres in Prairie Township to the City of Columbus as required by the Ohio Revised Code; and to declare an emergency.

Body

WHEREAS, a petition for the annexation of certain territory in Prairie Township was duly filed on behalf of the Richard and Cindy Williamson on January 9, 2012; and

WHEREAS, a hearing on said petition is scheduled before the Board of County Commissioners of Franklin County on February 14, 2012; and

WHEREAS, the Ohio Revised Code requires that before said hearing the Municipal Legislative Authority shall adopt a statement indicating what services, if any, the municipal corporation will provide to the territory proposed for annexation upon annexation; and

WHEREAS, the Ohio Revised Code requires that before said meeting the Municipal Legislative Authority adopt an ordinance stating zoning buffering conditions; and

WHEREAS, the parcel is located within the boundaries of the adopted Big Darby Watershed Action Plan, which recommends suburban residential for this area; and

WHEREAS, upon annexation, properties will have uniform access to City services as they become available; and

WHEREAS, due to well failure, the Director of the Department of Utilities has granted an administrative waiver to grant the applicants access to City water; and

WHEREAS, an emergency exists in the usual daily operation of the Department of Development in that it is immediately necessary to present this ordinance to the Franklin County Board of Commissioners in accordance with the Ohio Revised Code all for the preservation of the public peace, property, health safety and welfare; now, therefore,

BE IT ORDAINED BY THE COUNCIL OF THE CITY OF COLUMBUS:

Section 1. That the City of Columbus will provide the following municipal services for $.562 \pm acres$ in Prairie Township upon the annexation of said area to the city of Columbus:

Public Safety: The City of Columbus, Department of Public Safety will be able to provide the appropriate level of safety related services to the proposed annexation area. Such services will include police and fire protection as well as emergency medical service to the subject property.

While the petitioner for annexation may have proposed future development plans for the property in question, the Department of Public Safety requests that the City exercise its discretion in the coming development planning and review process to ensure any future development will be properly served by the Department of Public Safety. Discussions between the City and the present property owner or any future developers regarding post annexation changes in zoning or other changes to the property should include the Department of Public Safety and the Department of Development to ensure any proposed development of the annexation property may be adequately accommodated. Specific details for safety services are dependent upon the parameters of future development that is ultimately approved by the City.

Sanitation: Single family homes would qualify for city provided 90-gallon front curb refuse collection service. Any other development would require compliance with Title 13 requirements; Commercial/business uses are required to provide their own refuse collection.

Transportation: Maintenance will be available for any additional right-of-way that may be included in this annexation request. If this annexation contains existing signalized intersections, those intersections and signals are subject to Transportation Division Policy, which appeared in the December 6, 2003 Columbus City Bulletin, and any subsequent updates thereto.

Water: The annexation site is currently being served by a twelve (12") water main located in Doherty Road.

Sanitary Sewer: Department of Utility records indicate that the property can obtain sewer service by tapping

an existing 8-inch sanitary sewer situated within an easement adjacent to the eastern/rear property line. Any mainline extension is to be designed and constructed at the property owner's expense.

Storm Sewer: All storm sewers necessary for development/redevelopment of the area shall be designed in accordance with design policy and zoning codes in effect at the time of development. All sanitary and storm sewers required shall be constructed privately by the owners and developers at their own cost and expense with no cost to the City.

Section 2. If this $.562 \pm$ acre site is annexed, and if the City of Columbus permits uses in the annexed territory that the City of Columbus determines are clearly incompatible with the uses permitted under current county or township zoning regulations in the adjacent land remaining within Prairie Township, the Columbus City Council will require, in the zoning ordinance permitting the incompatible uses, the owner of the annexed territory to provide a buffer separating the use of the annexed territory and the adjacent land remaining within Prairie Township. For the purpose of this section, "buffer" includes open space, landscaping, fences, walls, and other structured elements: streets and street right-of-way; and bicycle and pedestrian paths and sidewalks.

Section 3. That for the reasons stated in the preamble hereto, which is hereby made a part hereof, this ordinance is hereby declared to be an emergency measure and shall take effect and be in force from and after its passage and approval by the Mayor or ten days after passage if the Mayor neither approves nor vetoes the same.

LEGAL DESCRIPTION ANNEXATION AN11-011 .562± Acres in Prairie Township 842 Doherty Road

Situated in the state of Ohio, County of Franklin, Township of Prairie, in Virginia Military Survey No. 7326, being all of a 0.562 acre tract conveyed to Richard & Cindy Williamson instrument # 201108150101433 all records being of the Recorder's Office, Franklin County, Ohio, and being more particularly described as followed:

Beginning at the northwest corner of said Williamson 0.562 acre tract and the Le H. Do, 0.562 acre tract, also being in the city of Columbus Corporation Line as established by Ordinance No. 830-79 and as shown of record in Miscellaneous Record 174, Page 439, and ordinance #152-99 as shown recorded in instrument #199909080228112 and also being on the east line of the Villiage at Thornapple Section 4, as is numbered and delineated upon the recorded plat thereof, of record in Plat Book 83, Page 64 and also being in the Original West right-of-way line of Doherty Road (30 feet Wide);

Thence easterly, along the north line of said Williamson 0.562 acre tract and the south line of said Le H Do 0.562 acre tract, along said corporation line cord 152-99 approximately 245 feet to a point at the northeast corner of the City of Columbus Corporation Line as established by Ordinance No. 830-79 and as said point also being the northeast corner of Williamson 0.562 acre tract, and the southeast corner of said Do acre tract, said point also being the northwest corner of Lot 157 of Chesapeake Farms Section 2 as is numbered and delineated upon the recorded plat thereof, of record in plat book 81, Page 75.

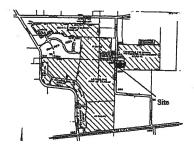
Thence southerly, along the east line of said Williamson 0.562 acre tract and along part of the west line of said Lot 157 of said Chesapeake Farms Section 2, and along said city of Columbus Corporation Line established by ordinance No. 830-79 approximately 100 feet to the southeast corner of said Williamson 0.562 acre tract, and the northeast corner of the Joseph T. & Sandra L. Nightwine 0.573 acre tract;

Thence westerly, along the north line of said Nightwine 0.573 acre tract and the south line of said Williamson 0.562 acre tract, and along an existing City of Columbus Corporation Line as established by Ordinance 2664-99 and as shown in Instrument #199801130008425 approximately 245 feet to a point in said City of Columbus Corporation Line as established by said Ordinance No. 830-79, also being a point in the east line of said The Village at Thornapple Section 4 in the Original west right-of-way of Doherty Road and also being the northwest corner of said Nightwine 0.573 acre tract, and the southwest corner of said Williamson 0.562 acre tract;

Thence northerly, along the west line of said Williamson 0.562 acre tract and the original west right-of-way line of Doherty Road and along said City of Columbus Corporation Line as established by Ordinance No. 830-79 and also being part of the east line of said The Village at Thronapple Section 4 approximately 100 feet to the place of beginning <u>CONTAINING 0.573</u> <u>ACRES</u> of land, more or less.

This Description was prepared from documents of record, recorded in the Franklin County Recorder's Office, and in the Franklin County Engineers Office for the purpose of Annexation only and is not intended for use as an actual field survey, By Richard Williamson on 10/17/2011

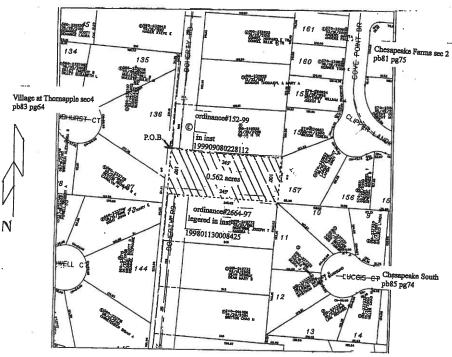
ANNEXATION AN11-011 ± .562 Acres in Prairie Township 842 Doherty Road



Proposed 0.562 acre annexation From Prairie twp to the city of Columbus

situate in v.m.s. No7326, Prairie, twp, Franklin county Ohio.

ANNEXATION
PLAT & DECRIPTION
ACCEPTABLE
DEAN C. RINGLE PE. P.S.
FRANKLIN COUNTY ENGINEER
10 31 11



LEGEND	RECEIVED
EXISTING CITY OF COLUMBUS CORP. LINE Ordinance #830-79 and recorded in Misc.Rec. 174, Page 439	OCT 3 1 2011 Franklin County Engineer Dean C. Ringle, P.E., P.S.
1 25' 50' 100'	-